

Concept plan presentation 1/17/07



lake ontario park

team

field operations New York, New York • landscape architecture and urban design **SCHOLLEN & COMPANY INC., Toronto, Ontario • landscape architecture KIDD CONSULTING, Toronto, Ontario - public engagement** HAMILTON, RABINOVITZ & ALSCHULER, New York, New York - economic strategy NORTH-SOUTH ENVIRONMENTAL, Campbellville, Ontario • terrestrial and aquatic habitat NINA-MARIE LISTER, Toronto, Ontario • ecology **CCL/IBI**, Richmond Hill, Ontario • civil and marine engineering **POULOUS AND CHEUNG, Markham, Ontario • transportation engineering** ARCHAEOLOGICAL SERVICES INC., Toronto, Ontario · archaeological assessment **UNTERMAN MCPHAIL ASSOCIATES, Toronto, Ontario • built and natural heritage**



18-month project in 4 phases:

- 1 review, synthesis and outreach
- 2 programming and problem solving
- 3 vision, design and visualization

4 revision to catalyze implementation



next steps in a public process:

June 2006

introduction, ideas and issues

January 2007

concept plan

June 2007

draft master plan

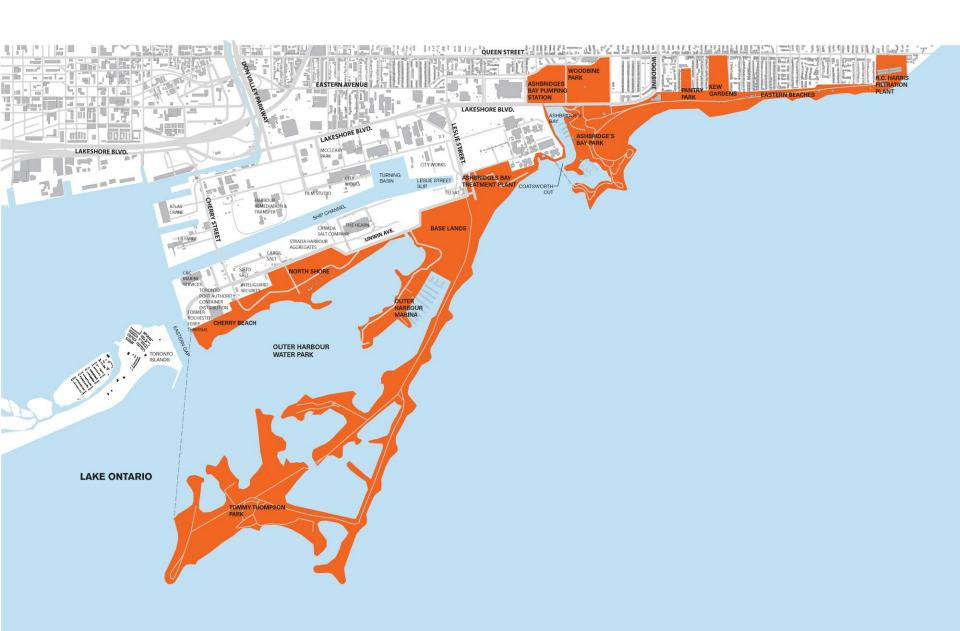
September 2007

final master plan

site qualities



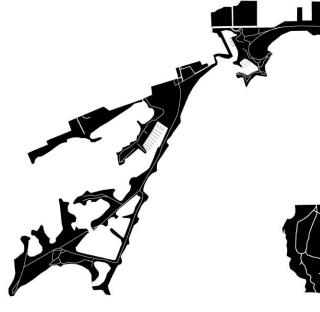
complex site





CENTRAL PARK New York, New York

340 hectares / 840 acres



LAKE ONTARIO PARK Toronto, Ontario

374 hectares / 925 acres



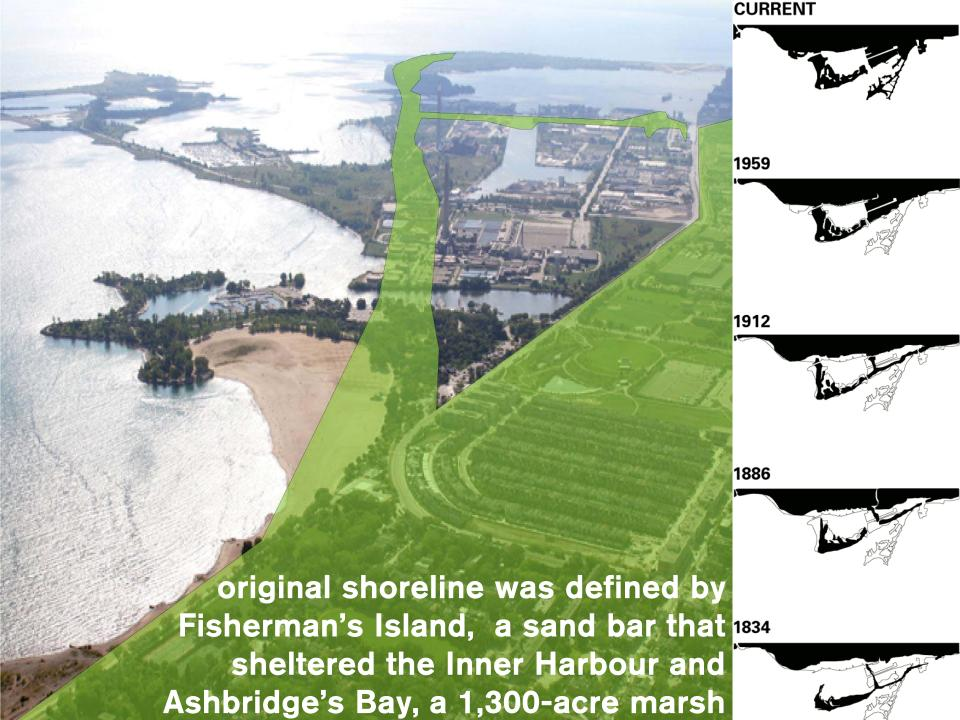
161 hectares / 398 acres



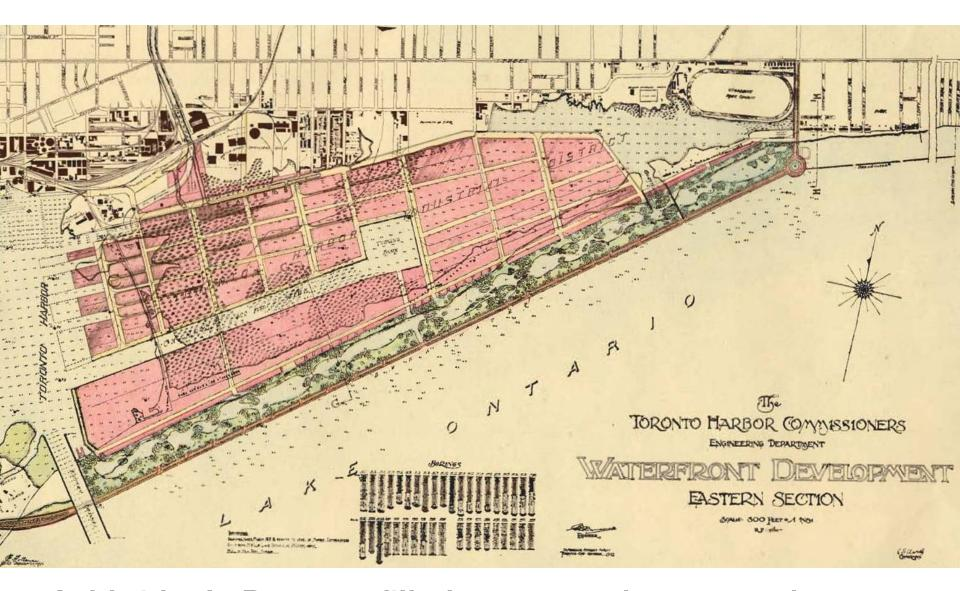
Vancouver, British Columbia

400 hectares / 988 acres

compared with other large parks, Lake Ontario Park is all edge, no interior





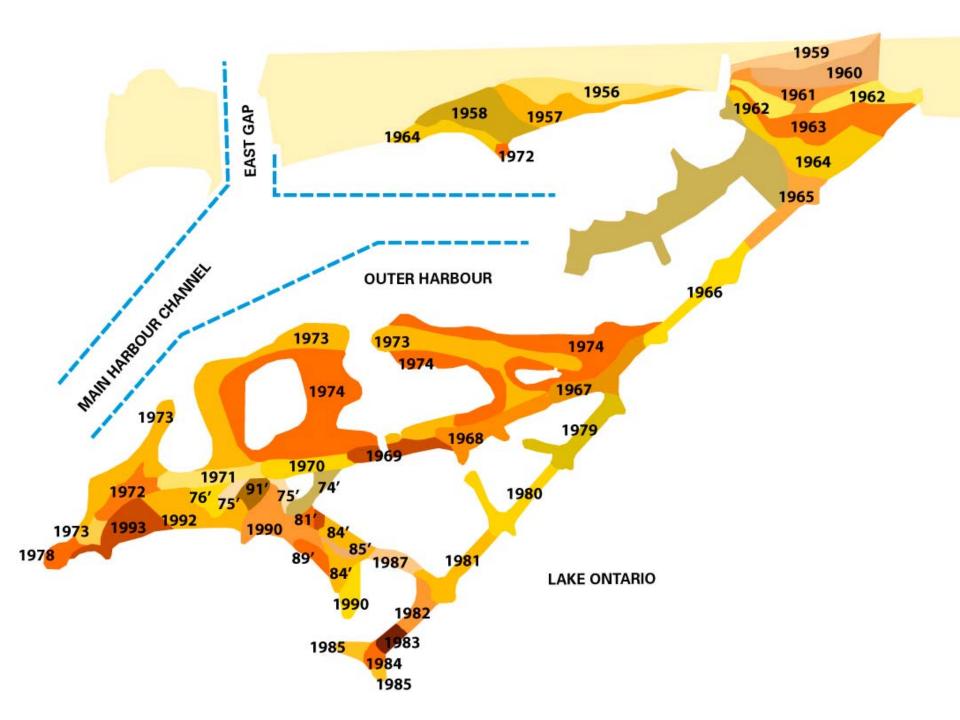


Ashbridge's Bay was filled to create the port and sewage treatment plant



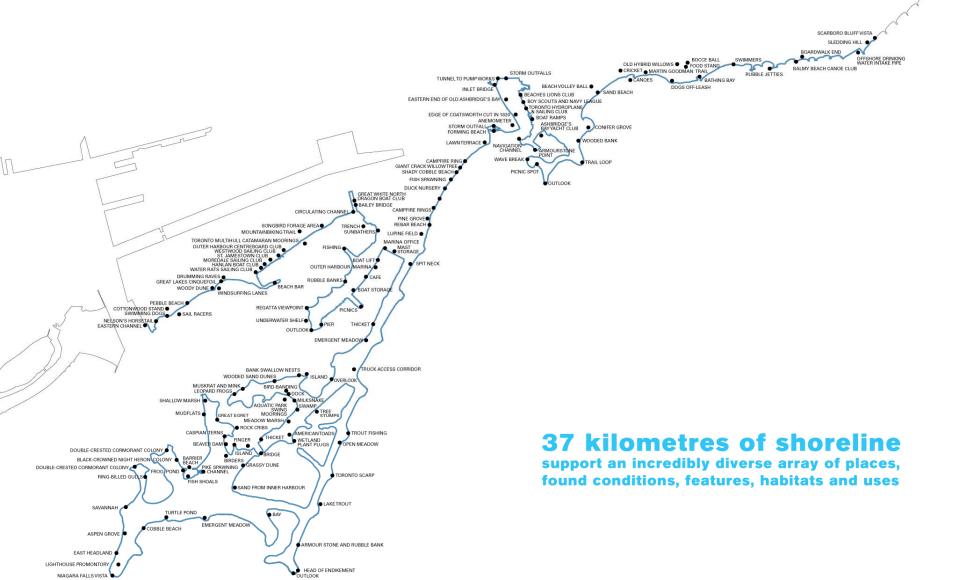


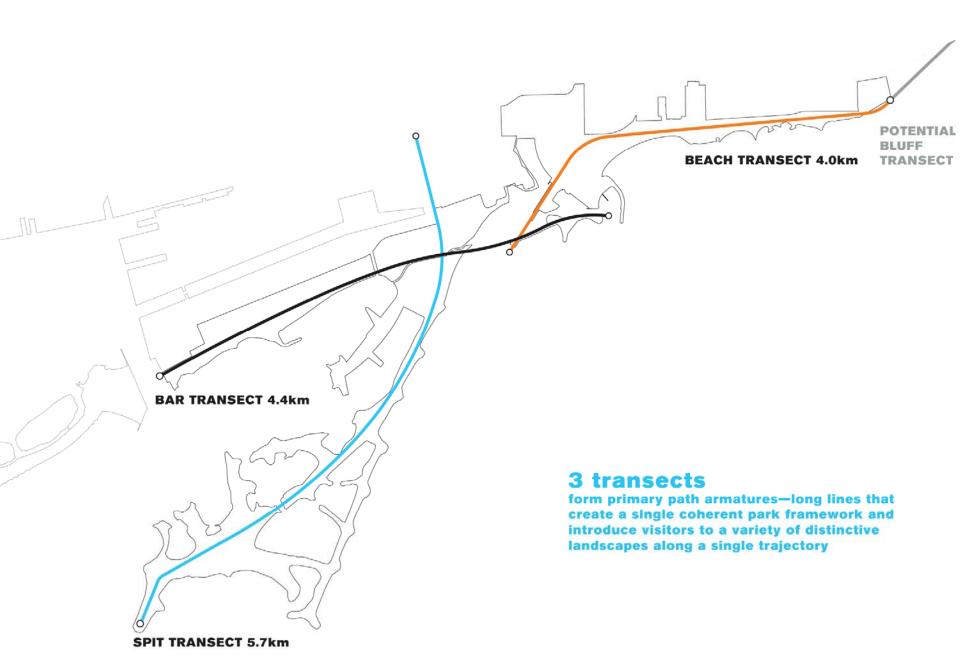
new defining landscapes emerged on created land

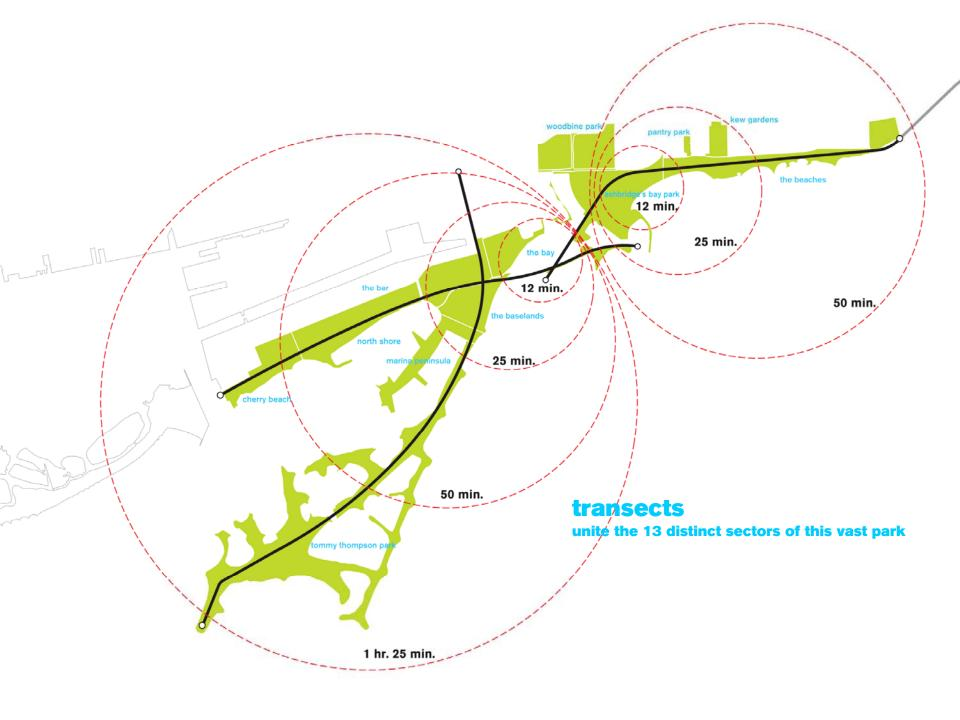


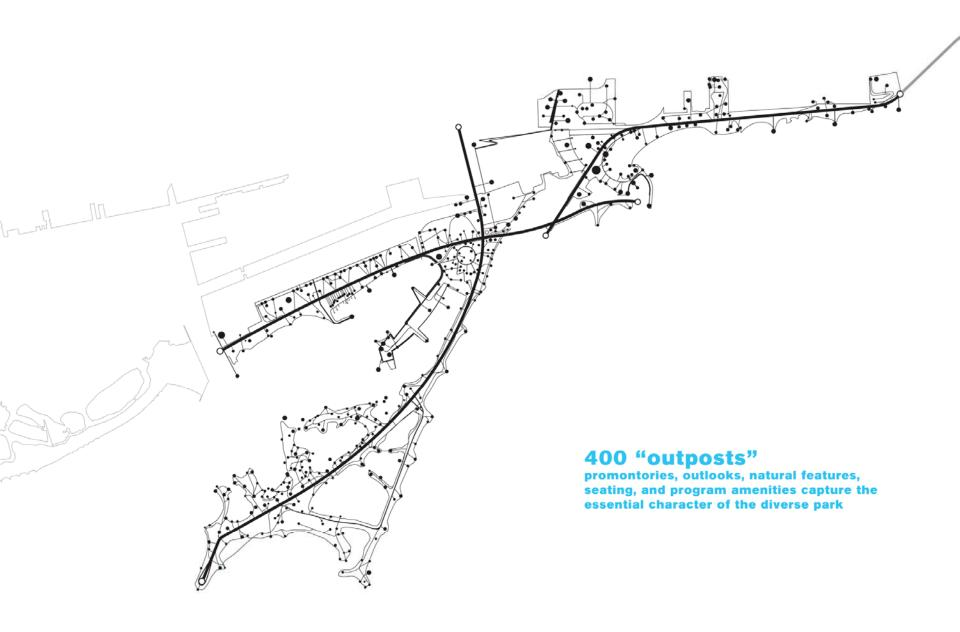
organizing ideas:

transects and outposts, the bar and the bay

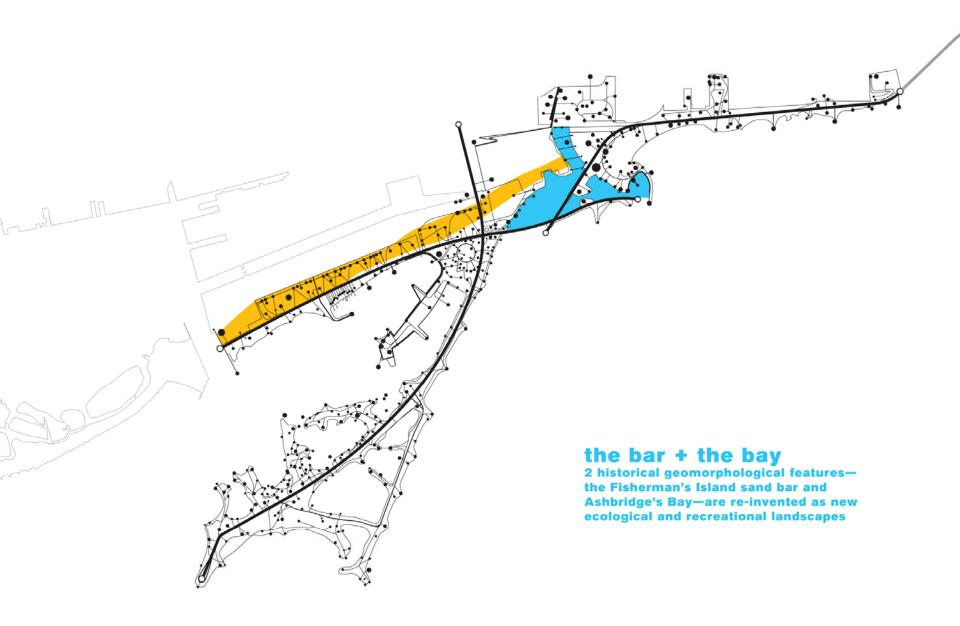










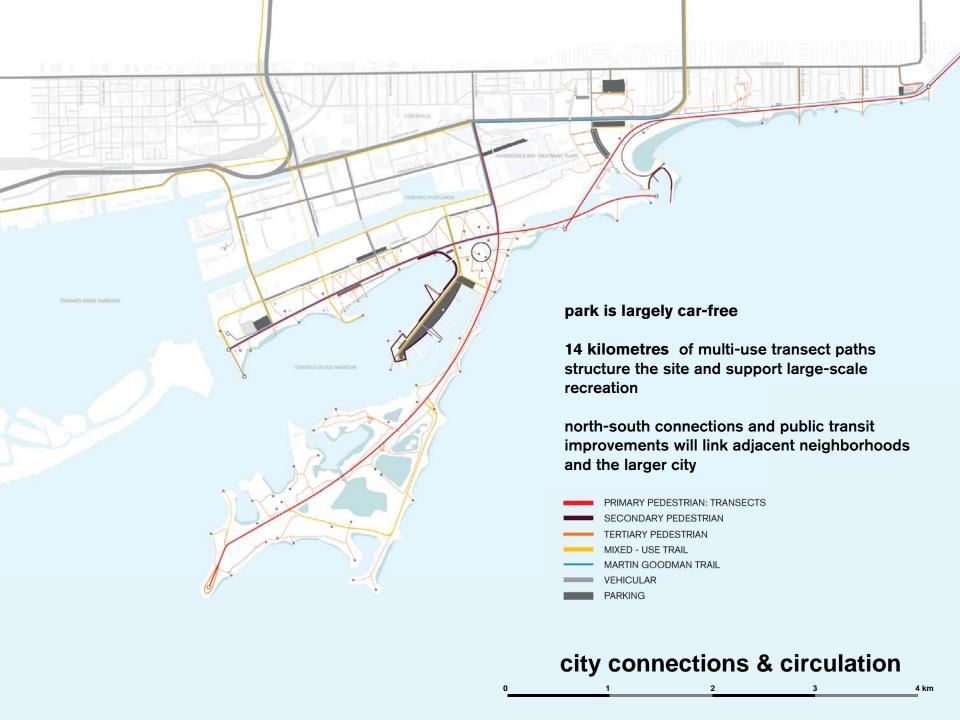


concept plan



concept plan

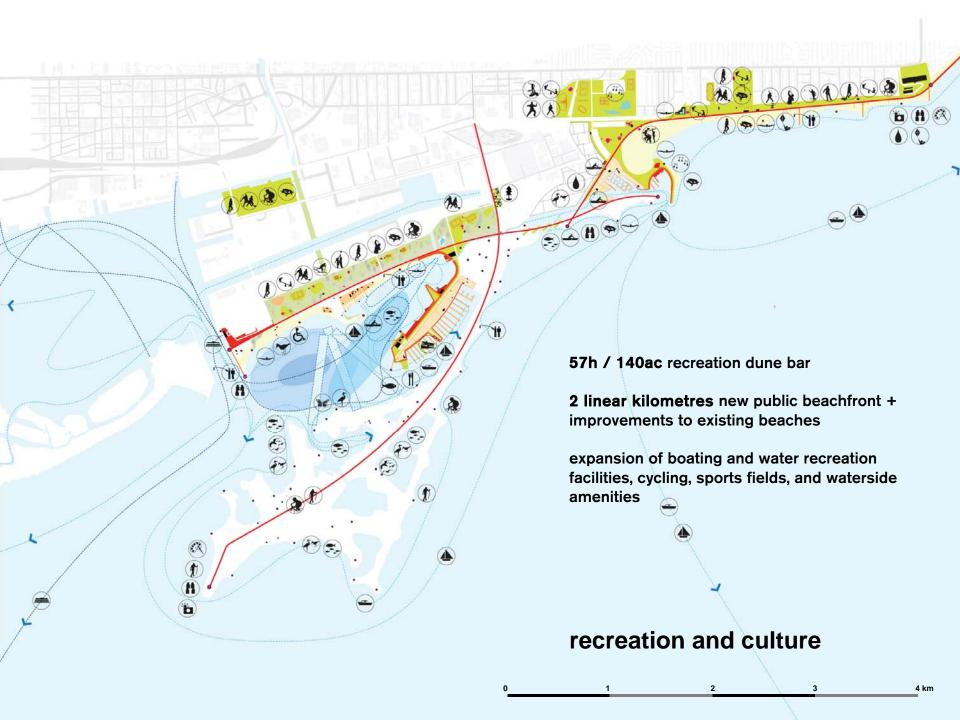
0 1 2 3 4 km





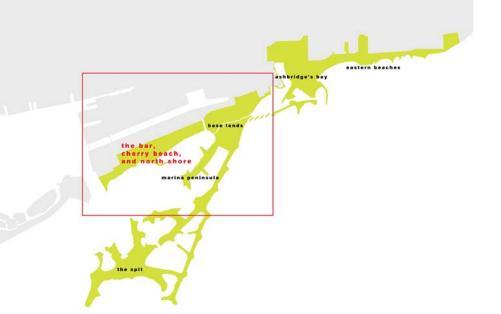
terrestrial and aquatic habitat

0 1 2 3 4 km





plan overlay on existing condition



the bar



The Bar

Expansive recreation area and greenway connector that ties together western end of park



FIRST NATIONS GROVE

SOCCER AND MULTI-USE FIELDS TENNIS COURTS BASKETBALL COURTS

COVERED PICNIC AREAS DUNE PLAYGROUND

HIKING, CYCLING, RUNNING CROSS COUNTRY TRAILS

HEARN SMOKESTACK

WATER PLAYGROUND/ SKATING POND

WILDLIFE HABITAT
COMMUNITY GARDENS

0 1<u>00 ______5</u>00 m

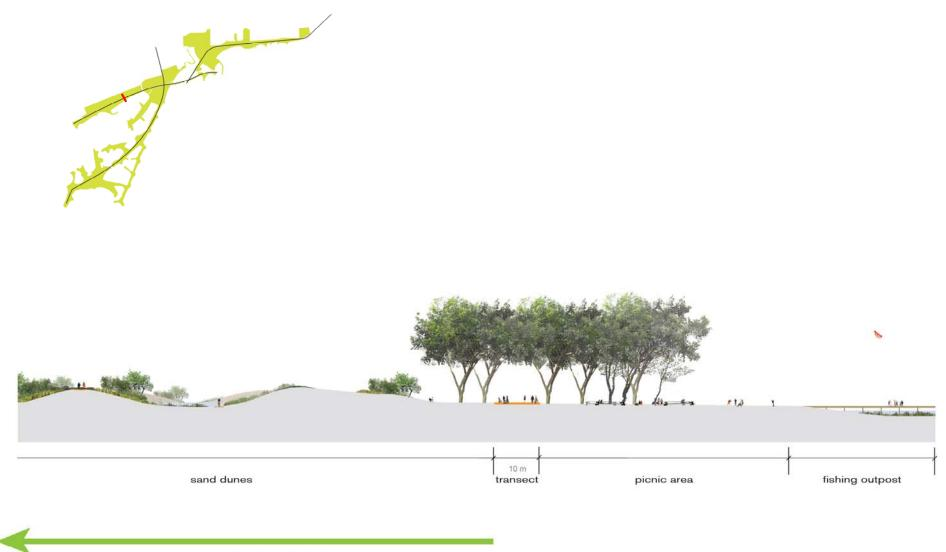








the bar



fisherman's island sandbar

bar transect

5 10 25 meters

Cherry Beach

Rustic, wooded beach with new edge at eastern gap



RECREATION PIER / BEACH RETENTION JETTY DOG BEACH

SWIMMING BEACH
WHEELCHAIR ACCESS BEACH

LIFEGUARD STATION CHANGING ROOMS

WINDSURFING BEACH + CLUB KITEBOARDING

100 _____500 m



Eastern Gap Ferry Dock

Great Lakes Destination / water ferries and taxis



CRUISE TERMINAL EASTERN GAP PROMENADE

RECREATION PIER /
BEACH RETENTION JETTY

1<u>00</u>_____500 m



North Shore

Water sports and waterfront recreation in a "cottage" setting



DON PROMONTORY

SAILING AND PADDLING CLUBS

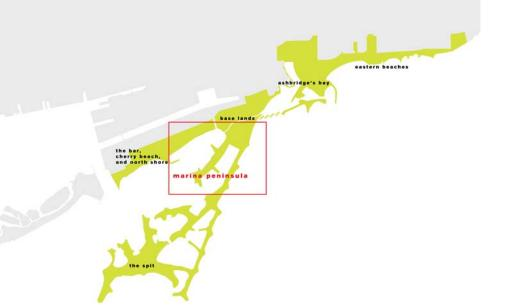
COVERED PICNIC AREA FISHING PIER SWIMMING BEACH

ADVENTURE CENTRE
PUBLIC DECK + WATER SPORTS
TTP INTERPRETIVE CENTRE
WILDLIFE HABITAT
HIKING, CANOEING, EDUCATION

0 1<u>00 ______5</u>00 m







the peninsula

Marina Peninsula

Public water access and views along an active recreation deck



Marina Peninsula

Public water access and views along an active recreation deck



WATER SPORTS
PENINSULA PROMENADE
FISHING PIERS
SAILING + PADDLING CLUBS
OUTER HARBOUR MARINA
SCUBA DIVING
PUBLIC BOAT LAUNCHES

RESTAURANTS
PROMONTORIES
OUTER HARBOUR VISTAS

TRAIL AND CHANNEL HEAD

1<u>00</u> 300 m

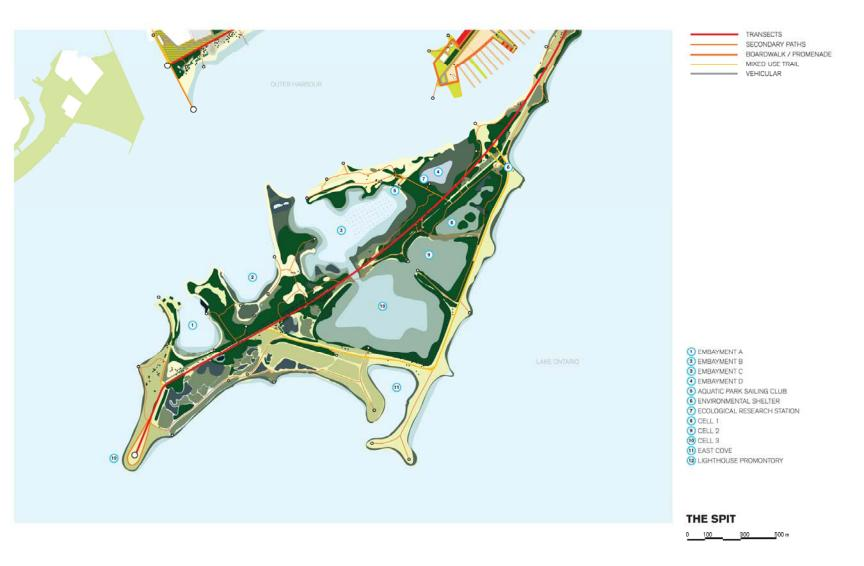




the spit

Tommy Thompson Park

Wild successional landscapes and habitats



Tommy Thompson Park

Wild successional landscapes and habitats



WILDLIFE HABITAT SUCCESSIONAL LANDSCAPES NATURAL FEATURE OUTPOSTS

EDUCATION / INTERPRETATION BIRD BANDING STATION RESEARCH

BIRDING AND WILDLIFE OBSERVATION

LIGHTHOUSE PROMONTORIES

SAILING CLUB TRCA CANOE LANDING

CYCLING, HIKING

DREDGE SAND DEPOSIT

) 1<u>00 300 5</u>00 m





spit transect

0 5 10 25 meter

Tommy Thompson Park

Lighthouse promontory a reminder that the Spit is man-made



base lands the bar, cherry beach, and north shore maring peninsule

the base lands

Base Lands

Accessible natural area centered around diverse swamp forest and marsh



Base Lands

Swamp forest, channel and ecological exploration



WILDLIFE HABITAT

TOMMY THOMPSON PARK GATEWAY

SWAMP FOREST OUTPOSTS RING BOARDWALK TRAILS AND BOARDWALKS

CHANNEL

BIRDING AND WILDLIFE OBSERVATION INTERPRETIVE ROUTES RESEARCH

HIKING, CANOEING

) 1<u>00</u> 300 i



GRASSLAND

little bluestem Schizachyrium scoparium switch grass Panicum virgatum indian grass Sorghastrum nutans goldenrods Solidago spp. asters Aster spp. common milkweed Asclepias syriaca wild columbine Aquelegia canadensis black-eyed susan Rudbeckia hirta ox-eye daisy Leucanthemum vulgare sedges Carex spp.



EARLY SUCCESSIONAL FOREST

trembling aspen Populus tremuloides balsam poplar Populus balsamilera white birch Betula papyrifiera yellow birch Betula alleghaniensis red maple Acer rubra silver maple Acer saccharinum ash Fraxinus spp. chokecherry Prunus virginiana sumac Rhus spp. rock ellm Ulmus thomasii red osier dogwood Cornus sericea



UPLAND FOREST

red oak Quercus rubra bur oak Quercus macrocarpa shagbark hickory Carya ovata black cherry Prunus serotina walnut Juglans nigra sassafras Sassafras albidum sugar maple Acer saccharum american beech Fagus grandifolia hemlock Tsuga canadensis white pine Prinus strobus



SWAMP FOREST

silver maple Acer saccharinum red maple Acer rubrum sycamore Platanus occidentalis black ash Fraxinus nigra swamp white oak Ouercus bicolor willow Salix spp. buttonbush Cephalanthus occidentalis spicebush Lindera benzoin burreed Sparganium spp. st. john's wort Hypericum perforatum cardinal flower Lobelia cardinalis marsh marigold Caltha palustris



TROUGH FORES

buttonbush Cephalanthus occidentalis spicebush Lindera benzoin willow shrubs Salix spp. winterberry holly Ilex verticillata



RIDGE FOREST

silver maple Acer saccharinum red maple Acer rubrum sycamore Platanus occidentalis black ash Fraxinus nigra swamp white oak Quercus bicolor sycamore Platanus occidentalis cottonwood Populus deltoids willow Salix spp. buttonbush Cephalanthus occidentalis spicebush Lindera benzoin burreed Sparganium spp. st. john's wort Hypericum perforatum cardinal flower Lobelia cardinalis marsh marigold Caltha palustris



BEACH THIC

willow shrubs Salix spp. red osier dogwood Cornus sericea field horsetail Equisetum arvensis balsam poplar Populus balsamilera juniper Juniperus spp.



OPEN WATER

yellow water-lily Nuphar lutea fragrant water-lily Nymphaea odorata pickerelweed Pontederia cordata water smartweed Polygonum amphibium

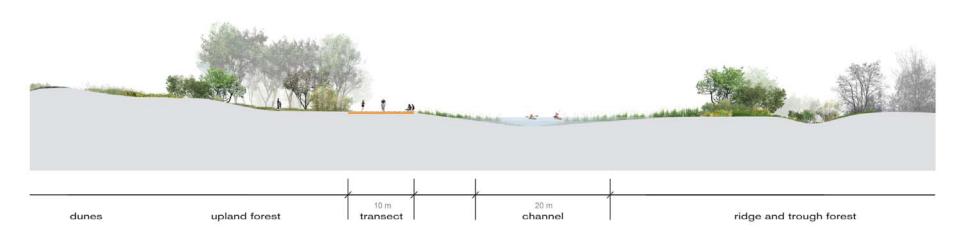


ECOLOGICAL TYPOLOGIES IN THE BASE LANDS



Channel creates:

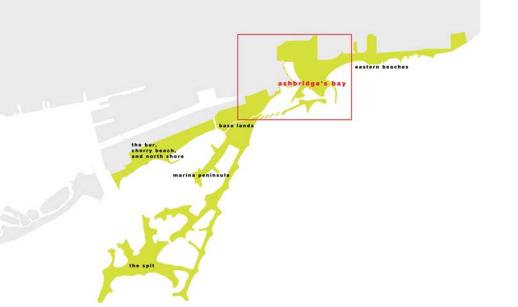
- 1) Dynamic water source that maintains mix and vitality of plant communities
- 2) Threshold between active park and wild park
- 3) Wetland interpretive route
- 4) Canoe access from Outer Harbour to Ashbridge's Bay



channel and bar transect

0 5 10 20 m





the bay

Ashbridge's Bay

Redesigned program hub of Lake Ontario Park Legible public waterscape that cleans the lake



Bridge, watercourse and filter wetland

East-west connection, 20-hectare green filter and protected watercourse



BAY BRIDGE AND BREAKWATER

RECREATION ISLANDS SWIMMING BEACHES CANOE AND KAYAK CHANNEL

PUBLIC SMALL BOAT LAUNCH SAILING, YACHT AND PADDLING CLUBS FISHING PIERS PROMONTORIES PICNIC AREA

FILTRATION WETLAND



EXISTING BOATING FACILITIES IN ASHBRIDGE'S BAY

Note: Lot lines of areas under lease are based on information provided by Goran Mitrevski, Department of Parks, Forestry & Recreation. Lots are approximate.

park edge as shown in concept plan
existing docks / boat launches
existing buildings

beaches lions club / balmy beach canoe club
1,603 m2

ashbridge's bay yacht club
31,407 m2

toronto hydroplane and sailing club
10,146 m2

navy league
2,458 m2



Forming beaches

Beach bars formed by 6,000 cubic metres of sand deposited annually in front of breakwater



BOATING SWIMMING FISHING PICNICS HABITAT

0 100 300 m







Ashbridge's Bay Park

Renovated core features new water playground, picnic grounds and beach volleyball



BOARDWALK

WATER PLAY GARDEN SWIMMING BEACH

BEACH VOLLEYBALL PICNIC AREAS RESTAURANTS

1<u>00</u> 300 m



Public boat and swimming bay; performance space on the water

New bay created to accommodate increased activity on the water



PUBLIC RECREATION BAY

SWIMMING DOCKS AND BEACH

AMPHITHEATRE AND FLOATING STAGE

VISITOR BOAT TIE UP

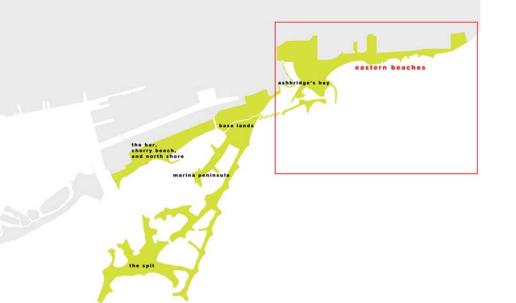
RESTAURANTS

PICNIC AREAS FISHING

1<u>00</u> 300 m



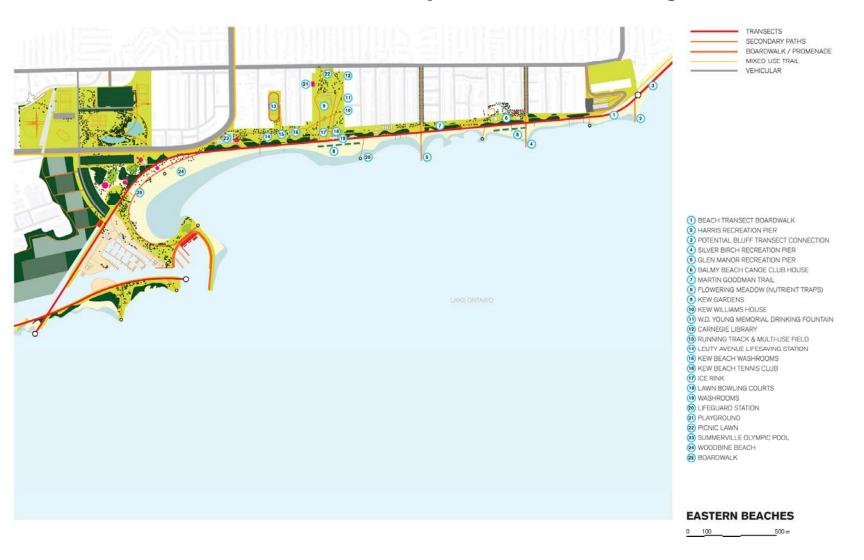




the beach

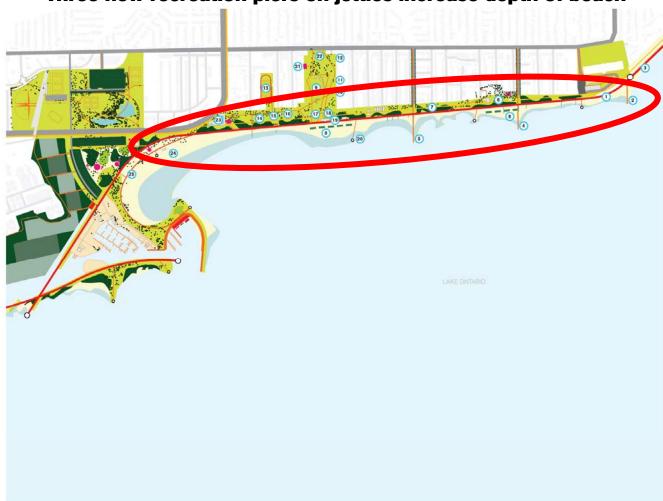
Eastern Beaches

New waterfront features and refreshed parks in "beaches" setting



Beaches boardwalk and recreation piers

Boardwalk widened and extended to RC Harris
Three new recreation piers on jetties increase depth of beach



BOARDWALK SWIMMING BEACH INDOOR / OUTDOOR POOLS

PUBLIC RECREATION PIERS BEACH-BUILDING JETTIES SWIMMING, DIVING, FISHING

RESTAURANTS
LIFEGUARD STATION
CHANGING ROOMS
DOG BEACH
PICNIC AREAS
PLAYGROUNDS
CANOE CLUB
LAWN BOWLING
TENNIS
ICE RINK

TRANSECT CONNECTION
BLUFF VIEW PROMONTORY
WATER FILTRATION
ART INSTALLATIONS
SLEDDING

100 500 m





beach transect

0 5 10 25 meters

Pumping Station Park and Woodbine Park

New skatepark, soccer and baseball fields



SOCCER BASEBALL SKATEBOARD PARK BASKETBALL COURTS

BANDSTAND

PLAYGROUNDS

GARDENS

0 100 500 m



Kew Gardens, Pantry Park and RC Harris

Existing parks along the beach refreshed and improved but not reprogrammed



SOCCER / MULTIUSE PLAY RUNNING TRACK WATER PLAY GARDEN

EVENTS AND JAZZ FEST PICNIC LAWN HISTORIC MONUMENTS

SOFTBALL RESTAURANTS CHANGING ROOMS

0 1<u>00 _____5</u>00 m





lake ontario park will be:













