# POR LANDS FLOOD PROTECTION

**Community Consultation February 22, 2018** 



At Waterfront Toronto, we work with our partners at the City of Toronto, Province of Ontario and Government of Canada.





# Chris Glaisek SVP Planning & Design, Waterfront Toronto

David Kusturin
Chief Project Officer, Waterfront Toronto















# 1989: Bringing back the Don



# 2007: Lower Don Lands Master Plan design competition





### **PORT LANDS ESTUARY**

reswith to the mer litter ascress the provisormental Lower Don Lambs, the MYVK Neuro approachoir the competition with heal within questions. "Where coins
the mouth of the Den River want to be and what from
a papelmetre inches estuary" of goat retrieves.

angeranal from these pleasures and from a very simple of semation spout the two types of park that one-encounters in Toyotto, the traditional square dir text from the utber gro. and the insignerty formed parts, gineesled from the maturial context of the Don Pine. Given these two statinst typologies. and the TRAC's edited law in tendertaking the new Hvertriant park, and the new mould unlike Danimpresented by the firsting Charnes.

naturalized moun, football, and retreational operand as her proprietings and new soliconstruct

Our vision for the Lower Date Lambs united the respicios frodus - intra single francisco for a

#### MVVA TEAM

Team Leader Michael Yah Yahansurgh Associatios, Inc. Titse York, NY + Combridge, MA

Creat Eastern Ecologie New York, NY

Traffic and Trave Civil Engineer

# A decade of planning

### 2006

Don Mouth Naturalization and Port Lands Flood Protection Project Environmental Assessment (DMNP EA) began

### 2011

Port Lands Acceleration Initiative

#### 2015

DMNP EA and Lower
Don Lands EA approved

#### 2017

\$1.25 billion funding for Port Lands Flood Protection

Port Lands Framework Plan and Villiers Island Precinct Plan approved

### 2007

International design competition

#### 2012

Port Lands
Framework Plan and
Villiers Island
Precinct Plan began

### 2016

Due Diligence report for Port Lands Flood Protection completed

# **The Port Lands Flood Protection Project**

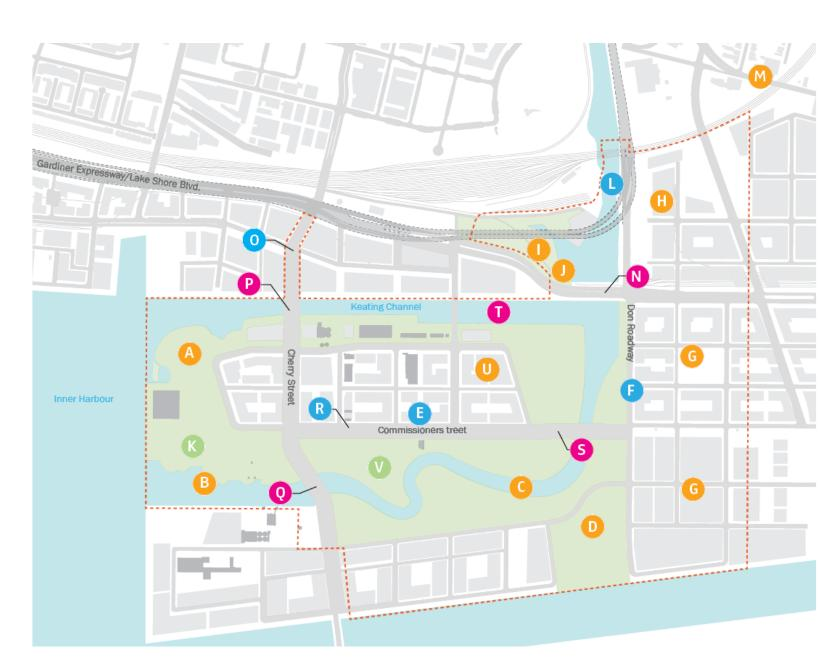




# What are we building?

- Cherry Street Stormwater and Lakefilling
- Polson Slip Naturalization
- Flood Protection: River Valley
- Don Greenway (Spillway & Wetland)
- E Site Wide Municipal Infrastructure
- P Don Roadway
- Don Roadway Valley Wall Feature
- East Harbour Flood Protection Land Form
- Sediment and Debris Management Area
- Flow Control Weirs
- Rromontory Park
- Hydro One Integration
- Eastern Avenue Flood Protection
- Lake Shore Road and Rail Bridge Modifications
- O Cherry Street Re-alignment (incl. BRT)
- P Cherry Street Bridge North (incl. BRT)
- Cherry Street Bridge South (vehicular only)
- Commissioners Street
- Commissioners Street Bridge (vehicular only)
- Keating Channel Modifications
- Villiers Island Grading
- River Park

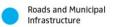




# **Earthworks/Flood Protection**

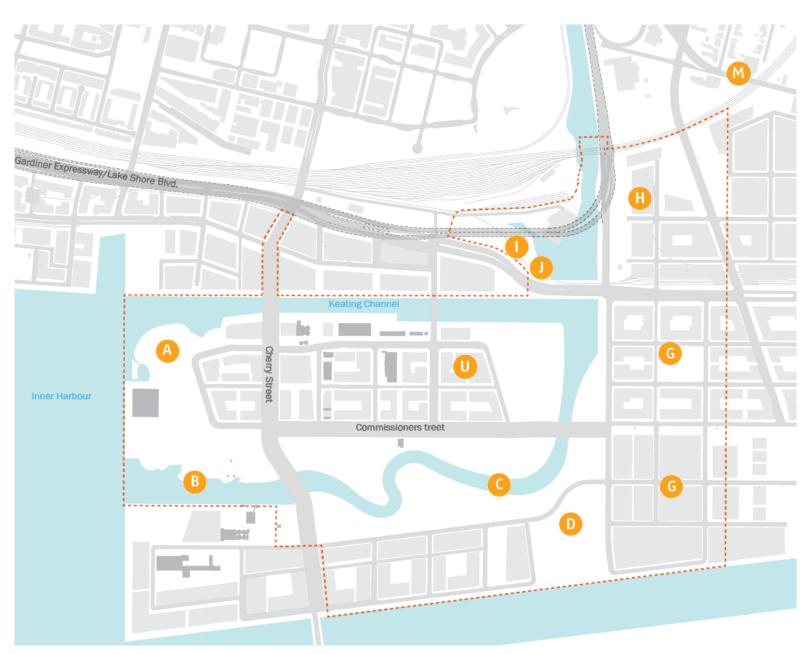
- Cherry Street Stormwater and Lakefilling
- Polson Slip Naturalization
- Flood Protection: River Valley
- Don Greenway (Spillway & Wetland)
- E Site Wide Municipal Infrastructure
- **F** Don Roadway
- C Don Roadway Valley Wall Feature
- East Harbour Flood Protection Land Form
- Sediment and Debris Management Area
- Flow Control Weirs
- R Promontory Park
- Hydro One Integration
- Eastern Avenue Flood Protection
- N Lake Shore Road and Rail Bridge Modifications
- O Cherry Street Re-alignment (incl. BRT)
- P Cherry Street Bridge North (incl. BRT)
- Cherry Street Bridge South (vehicular only)
- R Commissioners Street
- Commissioners Street Bridge (vehicular only)
- Keating Channel Modifications
- Villiers Island Grading
- River Park





Bridges & Structures

Earthworks/Flood Protection

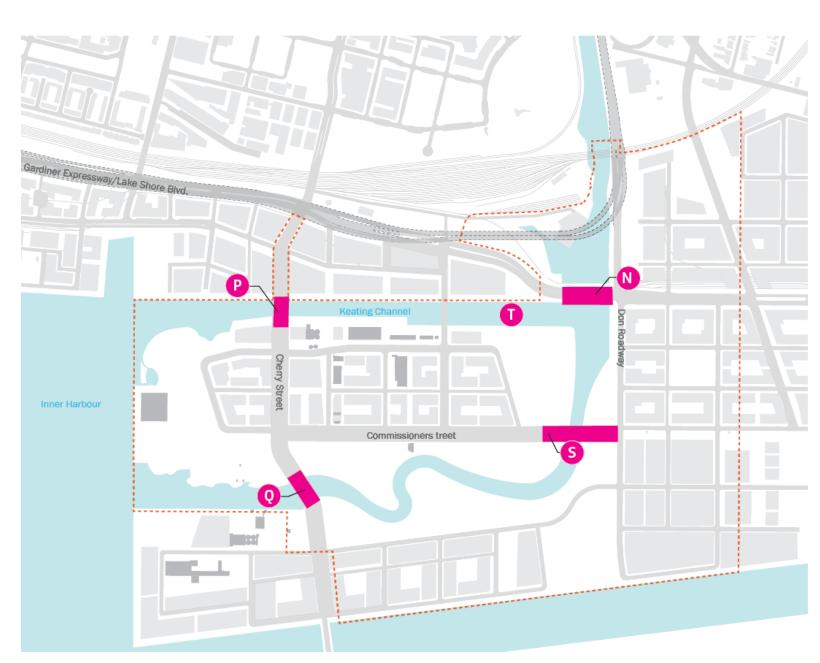


# **Bridges and Structures**

- Cherry Street Stormwater and Lakefilling
- B Polson Slip Naturalization
- Flood Protection: River Valley
- Don Greenway (Spillway & Wetland)
- E Site Wide Municipal Infrastructure
- F Don Roadway
- C Don Roadway Valley Wall Feature
- East Harbour Flood Protection Land Form
- Sediment and Debris Management Area
- Flow Control Weirs
- Promontory Park
- Hydro One Integration
- M Eastern Avenue Flood Protection
- Lake Shore Road and Rail Bridge Modifications
- O Cherry Street Re-alignment (incl. BRT)
- P Cherry Street Bridge North (incl. BRT)
- Cherry Street Bridge South (vehicular only)
- R Commissioners Street
- Commissioners Street Bridge (vehicular only)
- Keating Channel Modifications
- Villiers Island Grading
- River Park




Earthworks/Flood Protection



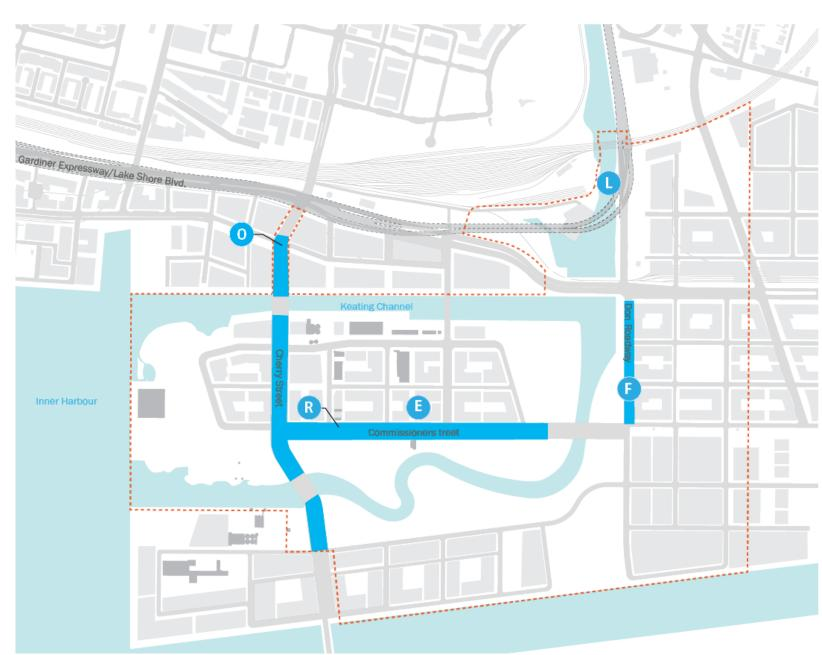
# **Roads and Municipal Services**

- Cherry Street Stormwater and Lakefilling
- B Polson Slip Naturalization
- Flood Protection: River Valley
- Don Greenway (Spillway & Wetland)
- E Site Wide Municipal Infrastructure
- P Don Roadway
- C Don Roadway Valley Wall Feature
- East Harbour Flood Protection Land Form
- Sediment and Debris Management Area
- Flow Control Weirs
- Promontory Park
- Hydro One Integration
- M Eastern Avenue Flood Protection
- Lake Shore Road and Rail Bridge Modifications
- O Cherry Street Re-alignment (incl. BRT)
- Cherry Street Bridge North (incl. BRT)
- Cherry Street Bridge South (vehicular only)
- Commissioners Street
- Commissioners Street Bridge (vehicular only)
- Keating Channel Modifications
- Villiers Island Grading
- River Park









# **Parks**

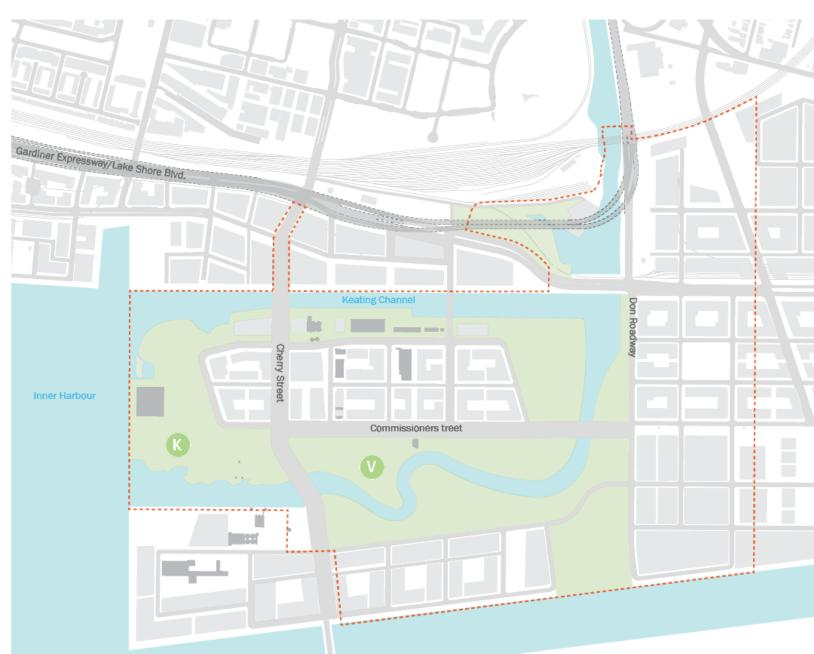
- Cherry Street Stormwater and Lakefilling
- B Polson Slip Naturalization
- Flood Protection: River Valley
- Don Greenway (Spillway & Wetland)
- E Site Wide Municipal Infrastructure
- **F** Don Roadway
- C Don Roadway Valley Wall Feature
- East Harbour Flood Protection Land Form
- Sediment and Debris Management Area
- Flow Control Weirs
- Rromontory Park
- Hydro One Integration
- M Eastern Avenue Flood Protection
- N Lake Shore Road and Rail Bridge Modifications
- O Cherry Street Re-alignment (incl. BRT)
- Cherry Street Bridge North (incl. BRT)
- Cherry Street Bridge South (vehicular only)
- R Commissioners Street
- Commissioners Street Bridge (vehicular only)
- Keating Channel Modifications
- Villiers Island Grading
- River Park



Roads and Municipal Infrastructure

Bridges & Structures

Earthworks/Flood Protection



# Our due diligence exercise

### Purpose

- What will we build?
- How will we build it?
- How long will it take?
- How much will it cost?
- How will we tackle unique challenges?

# Our due diligence exercise

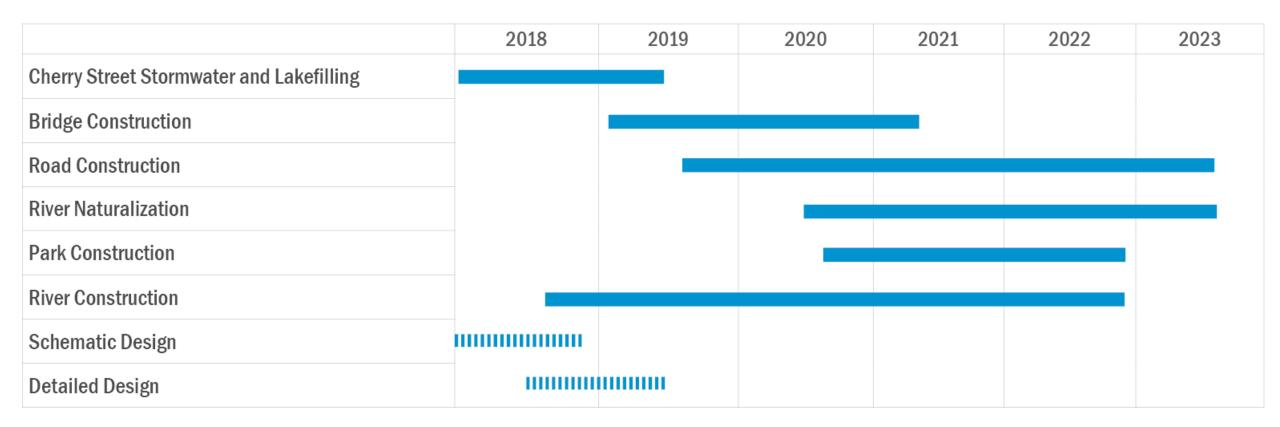
#### **Outcomes**

- What will we build?
  - ✓ Defined scope
- How will we build it?
  - ✓ Refined design and process
- How long will it take?
  - ✓ Seven years
- How much will it cost?
  - √ \$1.25 billion
- How will we tackle unique challenges?
  - ✓ Community-Based Risk Assessment



# **Next Steps**

# **Draft Construction Schedule**





## Public Consultation – What we've heard so far



#### Water

- Vibrancy/animation, especially along the water's edge
- Water activities
- Ensure many access points/connections for people across river and channels
- Focus on sustainability / water as a resource



#### **Nature**

Maximize naturalization and ensure connections for wildlife



#### **Special Qualities**

- Create views of the Inner Harbour and city
- Consider a mix of hardscaping (e.g. public squares, plazas) and natural green space
- Preserve local heritage and culture through adaptive reuse, art



#### **Programming**

Create recreational opportunities

# Public Consultation – Early results "What Makes a Great Park" Survey

### What are people missing in park experiences?

- Engage in environmental stewardship (tree planting, gardening)
- Meet my neighbours / socialize in my community

### What influences you to visit a new park?

- Ease of getting there
- To experience a new place
- Special features or amenities

### Other experiences or programming

- Farmer's markets
- Nature or wildlife walks
- Music
- Places to run or walk
- flexible, open areas

# Herb Sweeney, Associate Principal, MVVA

Matthew Urbanski, Principal, MVVA